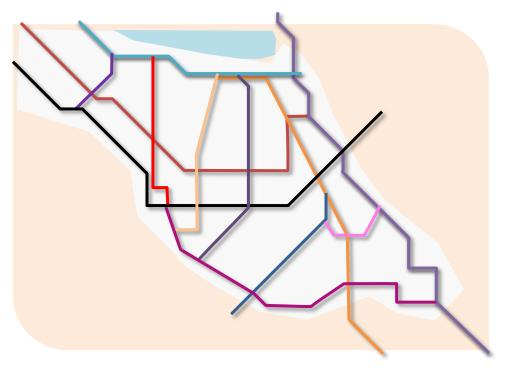


Caltrain – BATAC January 20, 2022



# Vision | Bicycle Superhighways

- Routes separated mainly from automobiles – 17 candidate corridors
- High-quality, joyful, connections throughout County
- Builds on existing trail networks
- Includes on-street bikeways currently being planned by local agencies



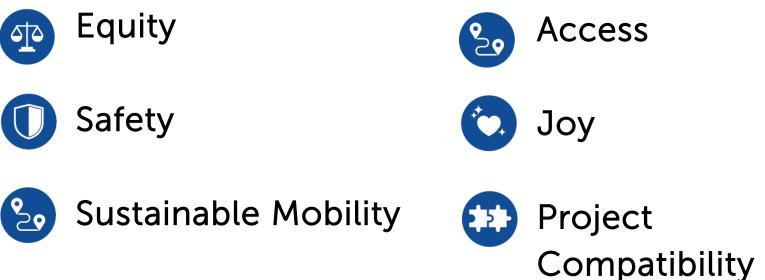


## What is a bike superhighway

Guideline	Description
Accessible	Backbone of regional bicycle network
Direct	Connect key destinations with few detours and stops
Dedicated	Separated from vehicular traffic
Low-Effort	Limited interruptions and low grades
Attractive	Positive and safe user experience; high quality materials and amenities



Goals

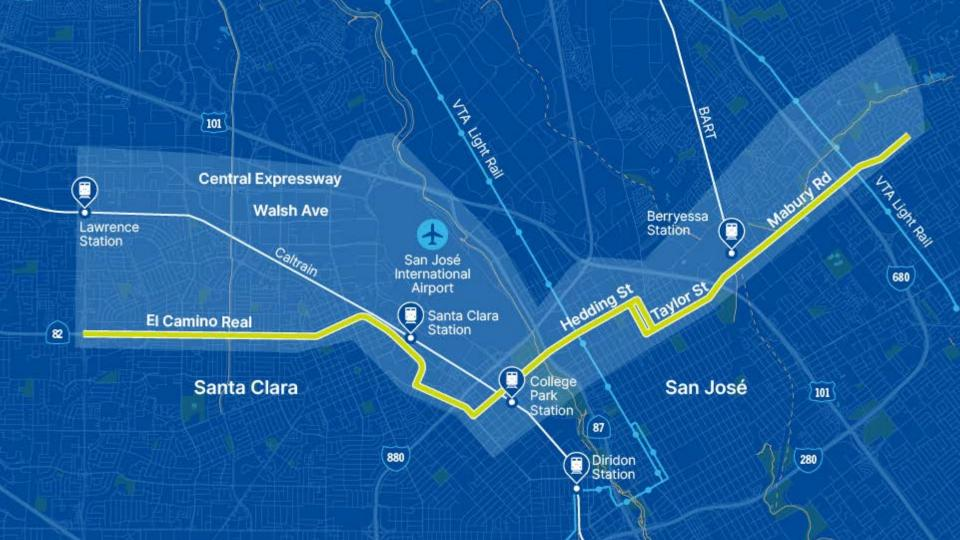




### **Three Alternatives + Three Areas**



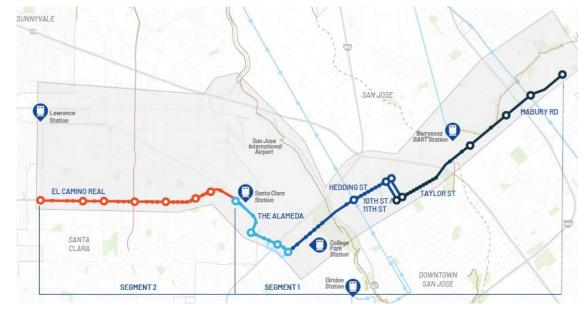




# **Implementation Approach**

- Environmentally clear entire corridor
- VTA to lead further engineering and environmental
- Segmented Construction

   o 1) Transit
  - Connectivity: Santa Clara to White Road
  - o 2) Commercial Connectivity: El Camino Real to Santa Clara Transit Center



# **El Camino**

#### Existing



Key Map







# **Hedding Street**



# Key Map





# **Taylor Street**

Existing



# Key Map







# Changing the Way We Do Business

- Focusing on equity
- Recognizing we cannot do this ourselves
- Stimulating a collaborative environment
- Paying and hiring Community Based Organizations



