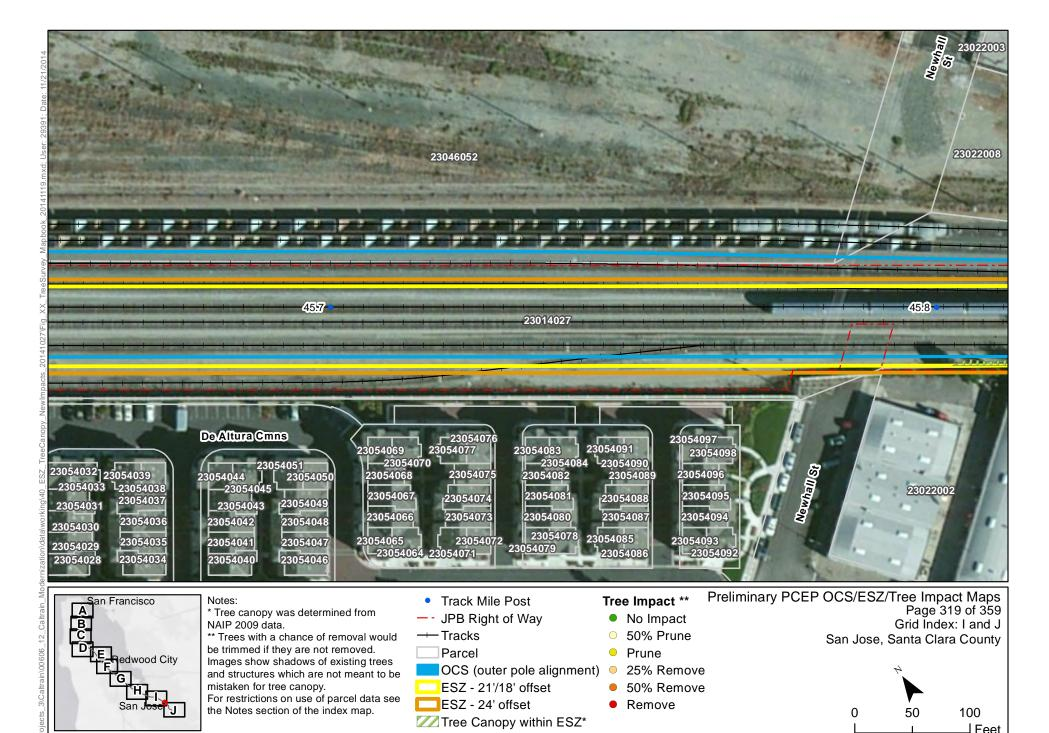
## Appendix J

# Preliminary Overhead Contact System/Electrical Safety Zone/Tree Impact Maps (Grid J)







- \* Tree canopy was determined from NAIP 2009 data.
- \*\* Trees with a chance of removal would be trimmed if they are not removed. Images show shadows of existing trees and structures which are not meant to be mistaken for tree canopy.
- For restrictions on use of parcel data see the Notes section of the index map.

- Track Mile Post
- - JPB Right of Way
- Tracks
- Parcel
- OCS (outer pole alignment)
- ESZ 21'/18' offset
- ESZ 24' offset
- Tree Canopy within ESZ\*

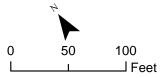
#### Tree Impact \*\*

- No Impact
- 50% Prune
- Prune
- 25% Remove
- 50% Remove
- Remove

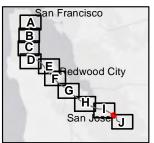
#### Preliminary PCEP OCS/ESZ/Tree Impact Maps Page 320 of 359

Grid Index: I and J

San Jose, Santa Clara County







\* Tree canopy was determined from NAIP 2009 data.

\*\* Trees with a chance of removal would be trimmed if they are not removed. Images show shadows of existing trees and structures which are not meant to be mistaken for tree canopy.

For restrictions on use of parcel data see the Notes section of the index map.

Track Mile Post

JPB Right of Way

— Tracks

Parcel

OCS (outer pole alignment)

ESZ - 21'/18' offset

ESZ - 24' offset Tree Canopy within ESZ\*

Tree Impact \*\*

No Impact

50% Prune

Prune

25% Remove

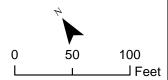
50% Remove

Remove

Preliminary PCEP OCS/ESZ/Tree Impact Maps Page 321 of 359

Grid Index: I and J

San Jose, Santa Clara County







- \* Tree canopy was determined from NAIP 2009 data.
- \*\* Trees with a chance of removal would be trimmed if they are not removed. Images show shadows of existing trees and structures which are not meant to be mistaken for tree canopy.
- For restrictions on use of parcel data see the Notes section of the index map.

- Track Mile Post
- - JPB Right of Way
- Tracks
- Parcel
- OCS (outer pole alignment)
- ESZ 21'/18' offset
- ESZ 24' offset
- Tree Canopy within ESZ\*

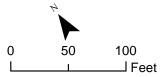
#### Tree Impact \*\*

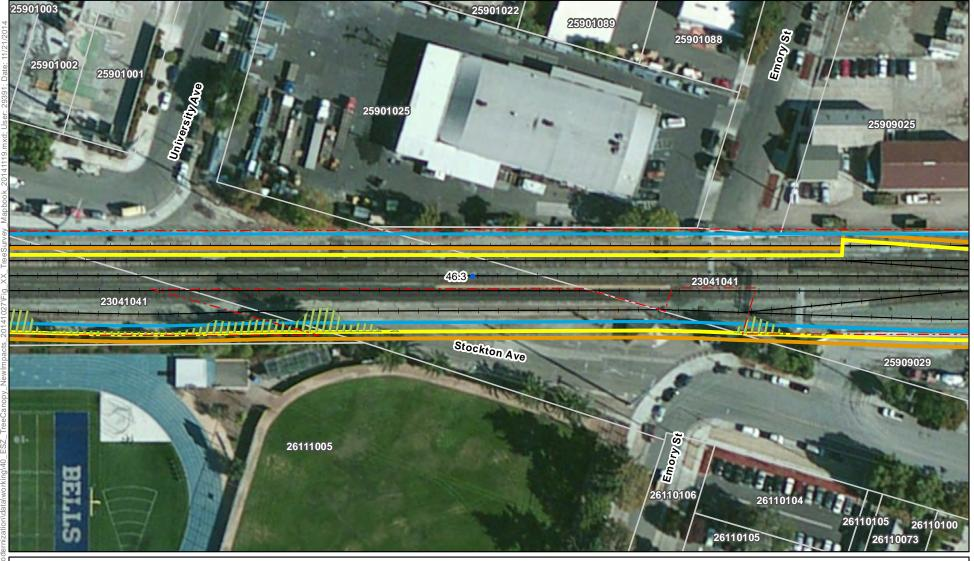
- No Impact
- 50% Prune
- Prune
- 25% Remove
- 50% Remove
- Remove

Preliminary PCEP OCS/ESZ/Tree Impact Maps Page 322 of 359

Grid Index: I and J San Jose, Santa Clara County

San Jose, Santa Clara County







\* Tree canopy was determined from NAIP 2009 data.

\*\* Trees with a chance of removal would be trimmed if they are not removed. Images show shadows of existing trees and structures which are not meant to be mistaken for tree canopy.

For restrictions on use of parcel data see the Notes section of the index map.

Track Mile Post

JPB Right of Way

— Tracks

Parcel

OCS (outer pole alignment)

ESZ - 21'/18' offset

ESZ - 24' offset

Tree Canopy within ESZ\*

Tree Impact \*\*

No Impact

50% Prune

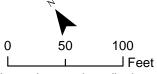
Prune

25% Remove

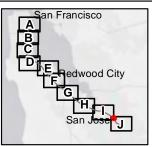
50% Remove

Remove

Preliminary PCEP OCS/ESZ/Tree Impact Maps
Page 323 of 359
Grid Index: I and J
San Jose, Santa Clara County







- \* Tree canopy was determined from NAIP 2009 data.
- \*\* Trees with a chance of removal would be trimmed if they are not removed. Images show shadows of existing trees and structures which are not meant to be mistaken for tree canopy.

For restrictions on use of parcel data see the Notes section of the index map.

- Track Mile Post
- - JPB Right of Way
- Tracks
- Parcel
- OCS (outer pole alignment)
- ESZ 21'/18' offset
- ESZ 24' offset
- Tree Canopy within ESZ\*

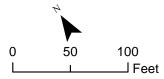
### Tree Impact \*\*

- No Impact
- 50% Prune
- Prune
- 25% Remove
- 50% Remove
- Remove

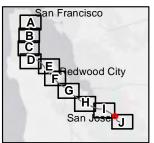
#### Preliminary PCEP OCS/ESZ/Tree Impact Maps Page 324 of 359

Grid Index: I and J

San Jose, Santa Clara County







- \* Tree canopy was determined from NAIP 2009 data.
- \*\* Trees with a chance of removal would be trimmed if they are not removed. Images show shadows of existing trees and structures which are not meant to be mistaken for tree canopy.

For restrictions on use of parcel data see the Notes section of the index map.

- Track Mile Post
- JPB Right of Way
- Tracks
- Parcel
- OCS (outer pole alignment)
- ESZ 21'/18' offset
- ESZ 24' offset
- Tree Canopy within ESZ\*


### Tree Impact \*\*

- No Impact
- 50% Prune
- Prune
- 25% Remove 50% Remove
- Remove

#### Preliminary PCEP OCS/ESZ/Tree Impact Maps Page 325 of 359 Grid Index: J

San Jose, Santa Clara County

100 J Feet





\* Tree canopy was determined from NAIP 2009 data.

\*\* Trees with a chance of removal would be trimmed if they are not removed. Images show shadows of existing trees and structures which are not meant to be mistaken for tree canopy.

For restrictions on use of parcel data see the Notes section of the index map.

Track Mile Post

-- JPB Right of Way

<del>─</del> Tracks

Parcel

OCS (outer pole alignment)

ESZ - 21'/18' offset

ESZ - 24' offset

Tree Canopy within ESZ\*

Tree Impact \*\*

No Impact

50% Prune

Prune

25% Remove50% Remove

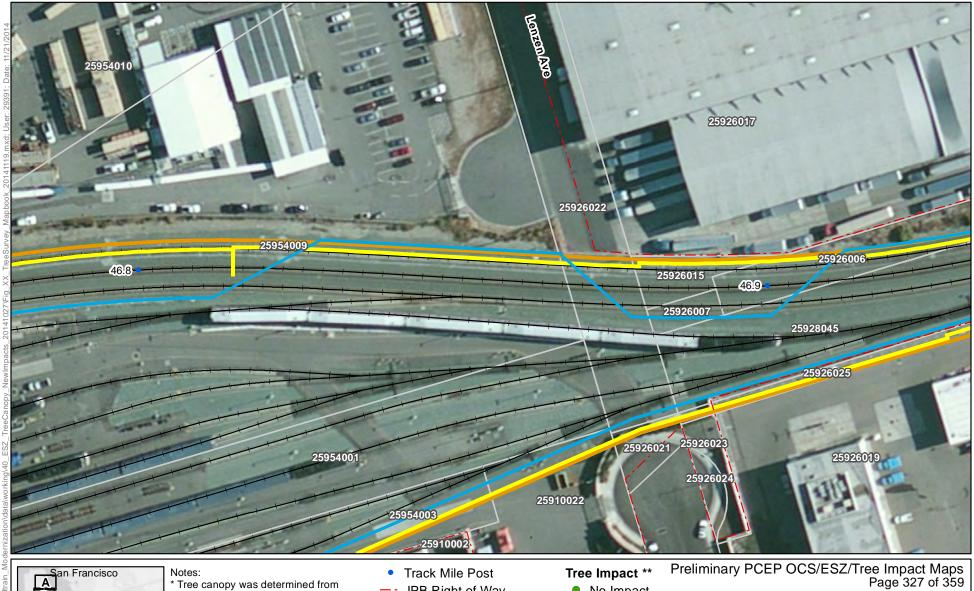
Remove

Preliminary PCEP OCS/ESZ/Tree Impact Maps Page 326 of 359

Grid Index: J

San Jose, Santa Clara County

0 50 100 L Feet





- \* Tree canopy was determined from NAIP 2009 data.
- \*\* Trees with a chance of removal would be trimmed if they are not removed. Images show shadows of existing trees and structures which are not meant to be mistaken for tree canopy.

For restrictions on use of parcel data see the Notes section of the index map.

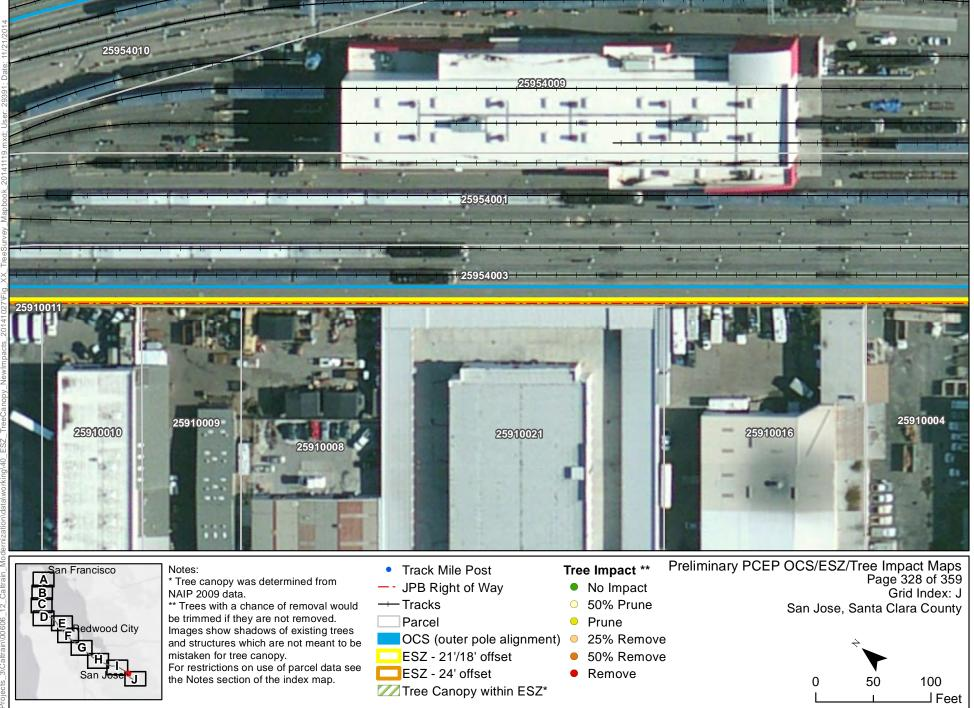
- Track Mile Post
- JPB Right of Way
- Tracks
- Parcel
- OCS (outer pole alignment)
- ESZ 21'/18' offset
- ESZ 24' offset Tree Canopy within ESZ\*

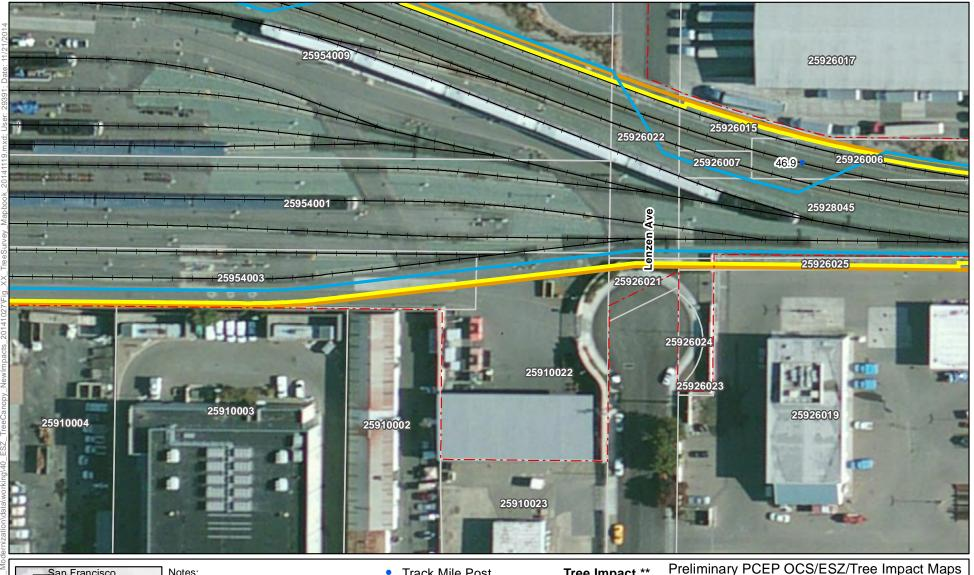
- Tree Impact \*\*
- No Impact
- 50% Prune
- Prune
- 25% Remove 50% Remove
- Remove

100 J Feet

San Jose, Santa Clara County

Grid Index: J







\* Tree canopy was determined from NAIP 2009 data.

\*\* Trees with a chance of removal would be trimmed if they are not removed. Images show shadows of existing trees and structures which are not meant to be mistaken for tree canopy.

For restrictions on use of parcel data see the Notes section of the index map.

Track Mile Post

JPB Right of Way

— Tracks

Parcel

OCS (outer pole alignment)

ESZ - 21'/18' offset

ESZ - 24' offset Tree Canopy within ESZ\* Tree Impact \*\*

No Impact

50% Prune

Prune

25% Remove 50% Remove

Remove

100

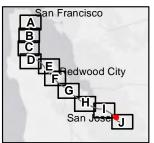
San Jose, Santa Clara County

Page 329 of 359

Grid Index: J

J Feet





\* Tree canopy was determined from NAIP 2009 data.

\*\* Trees with a chance of removal would be trimmed if they are not removed. Images show shadows of existing trees and structures which are not meant to be mistaken for tree canopy.

For restrictions on use of parcel data see the Notes section of the index map.

Track Mile Post

JPB Right of Way

— Tracks

Parcel

OCS (outer pole alignment)

ESZ - 21'/18' offset

ESZ - 24' offset Tree Canopy within ESZ\*

No Impact

50% Prune

Prune

25% Remove

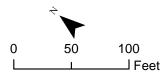
50% Remove

Remove

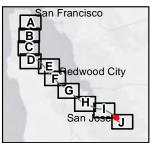
Preliminary PCEP OCS/ESZ/Tree Impact Maps Page 330 of 359

Grid Index: J

San Jose, Santa Clara County







\* Tree canopy was determined from NAIP 2009 data.

\*\* Trees with a chance of removal would be trimmed if they are not removed. Images show shadows of existing trees and structures which are not meant to be mistaken for tree canopy.

For restrictions on use of parcel data see the Notes section of the index map.

Track Mile Post

JPB Right of Way

— Tracks

Parcel

OCS (outer pole alignment)

ESZ - 21'/18' offset

ESZ - 24' offset

Tree Canopy within ESZ\*

Tree Impact \*\*

No Impact

50% Prune

Prune

25% Remove

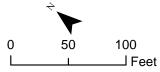
50% Remove

Remove

Preliminary PCEP OCS/ESZ/Tree Impact Maps Page 331 of 359

age 331 of 359 Grid Index: J

San Jose, Santa Clara County







- \* Tree canopy was determined from NAIP 2009 data.
- \*\* Trees with a chance of removal would be trimmed if they are not removed. Images show shadows of existing trees and structures which are not meant to be mistaken for tree canopy.

For restrictions on use of parcel data see the Notes section of the index map.


- Track Mile Post
- - JPB Right of Way
- <del>─</del> Tracks
- Parcel
- OCS (outer pole alignment)
- ESZ 21'/18' offset
- ESZ 24' offset

  Tree Canopy within ESZ\*

- Tree Impact \*\*
- No Impact
- 50% Prune
- Prune
- 25% Remove50% Remove
- Remove

Preliminary PCEP OCS/ESZ/Tree Impact Maps Page 332 of 359 Grid Index: J San Jose, Santa Clara County

> 0 50 100 L \_ \_ \_ Feet





\* Tree canopy was determined from NAIP 2009 data.

\*\* Trees with a chance of removal would be trimmed if they are not removed. Images show shadows of existing trees and structures which are not meant to be mistaken for tree canopy.

For restrictions on use of parcel data see the Notes section of the index map.

Track Mile Post

JPB Right of Way

<del>─</del> Tracks

Parcel

OCS (outer pole alignment)

ESZ - 21'/18' offset

ESZ - 24' offset

Tree Canopy within ESZ\*

Tree Impact \*\*

No Impact

50% Prune

Prune

25% Remove

50% Remove

Remove

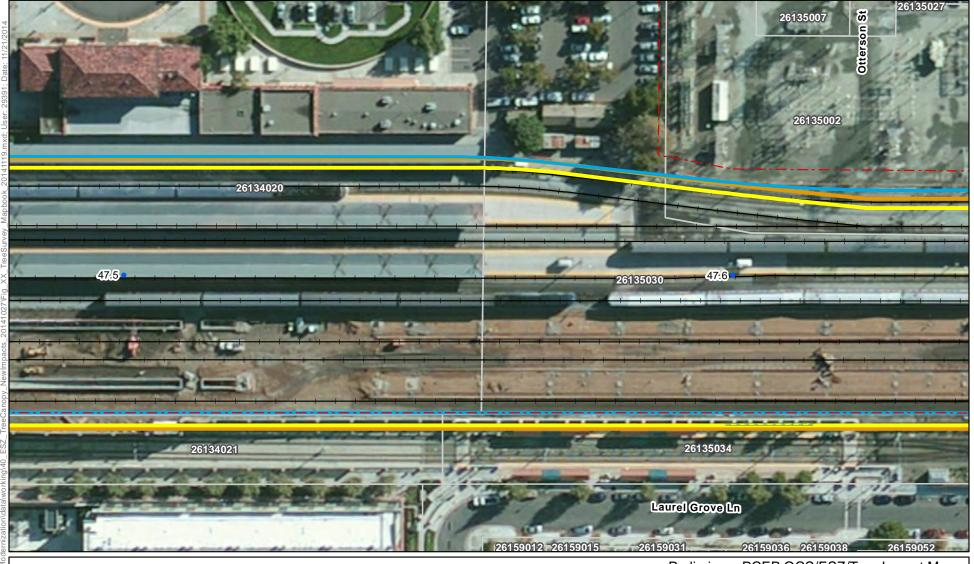
Preliminary PCEP OCS/ESZ/Tree Impact Maps Page 333 of 359

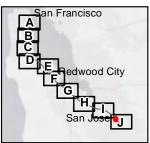
age 333 of 359 Grid Index: J

San Jose, Santa Clara County

z **✓**0 50 100

L \_ \_ \_ Feet





\* Tree canopy was determined from NAIP 2009 data.

\*\* Trees with a chance of removal would be trimmed if they are not removed. Images show shadows of existing trees and structures which are not meant to be mistaken for tree canopy.

For restrictions on use of parcel data see the Notes section of the index map.

Track Mile Post

— - JPB Right of Way

— Tracks

Parcel

OCS (outer pole alignment)

ESZ - 21'/18' offset

ESZ - 24' offset

Tree Canopy within ESZ\*

Tree Impact \*\*

No Impact

50% Prune

Prune

25% Remove

50% Remove

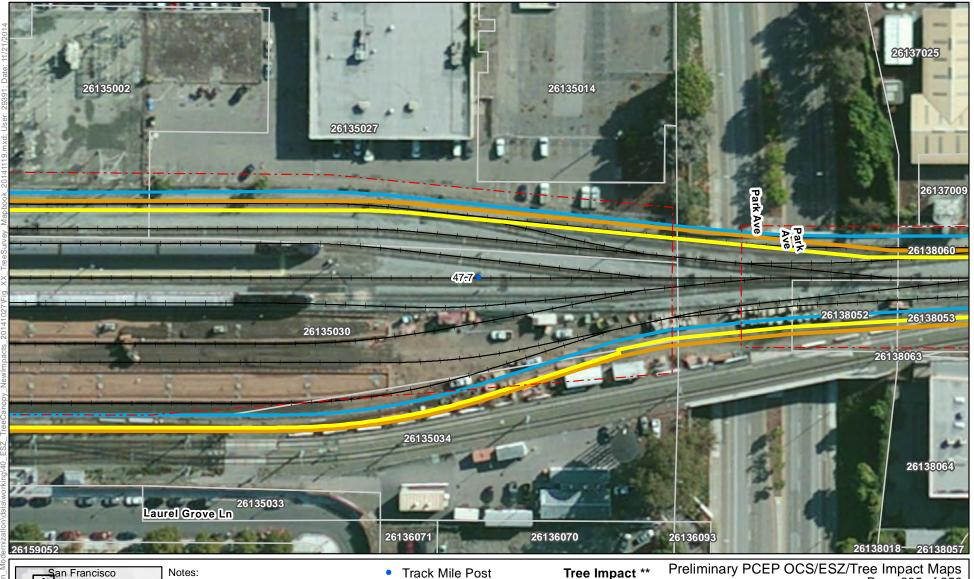
Remove

Preliminary PCEP OCS/ESZ/Tree Impact Maps Page 334 of 359

Grid Index: J

San Jose, Santa Clara County

z **✓**0 50 100
L \_ \_ \_ Feet





\* Tree canopy was determined from NAIP 2009 data.

\*\* Trees with a chance of removal would be trimmed if they are not removed. Images show shadows of existing trees and structures which are not meant to be mistaken for tree canopy.

For restrictions on use of parcel data see the Notes section of the index map.

- Track Mile Post
- JPB Right of Way
- Tracks
- Parcel
- OCS (outer pole alignment)
- ESZ 21'/18' offset
- ESZ 24' offset
- Tree Canopy within ESZ\*

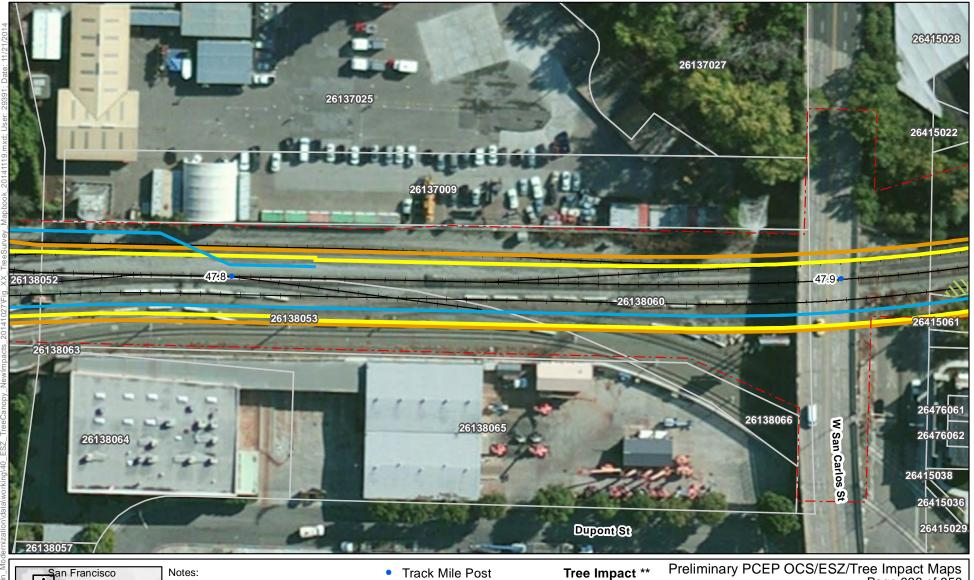
- No Impact
- 50% Prune
- Prune
- 25% Remove
- 50% Remove
- Remove

# Page 335 of 359

Grid Index: J

San Jose, Santa Clara County

100 J Feet





\* Tree canopy was determined from NAIP 2009 data.

\*\* Trees with a chance of removal would be trimmed if they are not removed. Images show shadows of existing trees and structures which are not meant to be mistaken for tree canopy.

For restrictions on use of parcel data see the Notes section of the index map.

JPB Right of Way

— Tracks

Parcel

OCS (outer pole alignment)

ESZ - 21'/18' offset

ESZ - 24' offset

Tree Canopy within ESZ\*

No Impact

50% Prune

Prune

25% Remove 50% Remove

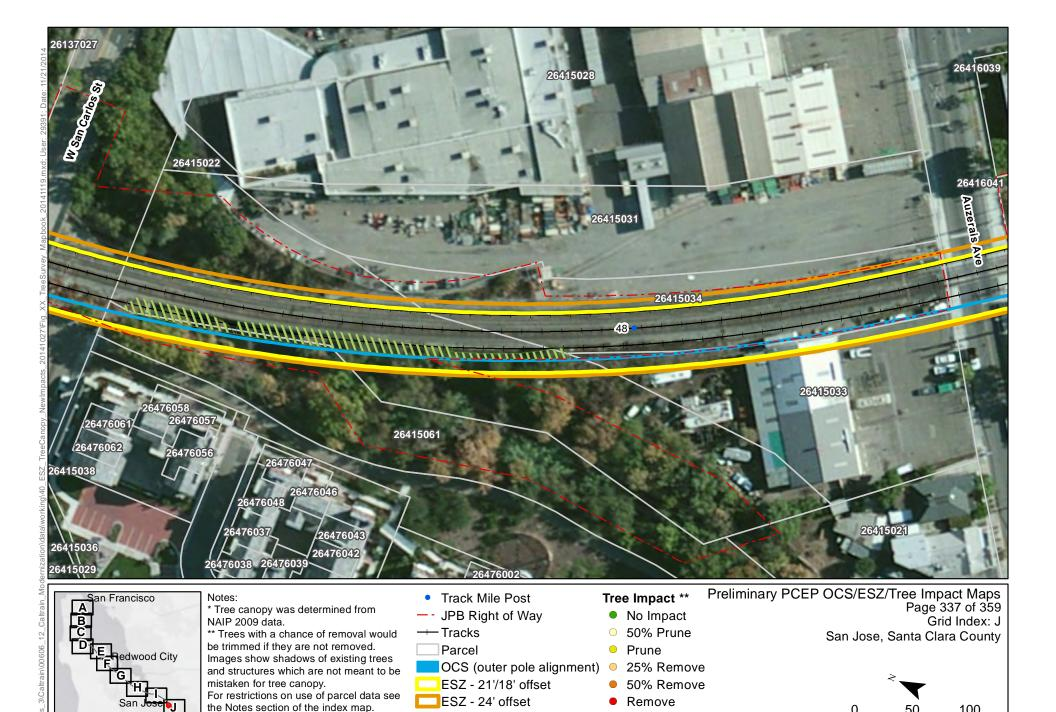
Remove

Page 336 of 359

Grid Index: J

San Jose, Santa Clara County

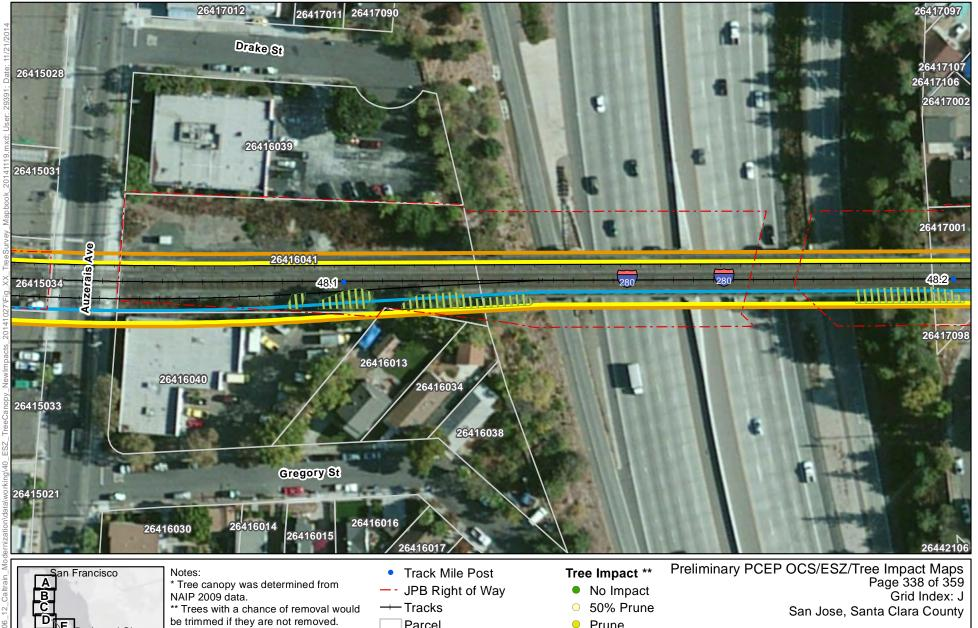
100 J Feet



Tree Canopy within ESZ\*

100

J Feet





Images show shadows of existing trees and structures which are not meant to be mistaken for tree canopy.

For restrictions on use of parcel data see the Notes section of the index map.

Parcel

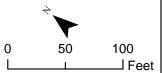
OCS (outer pole alignment)

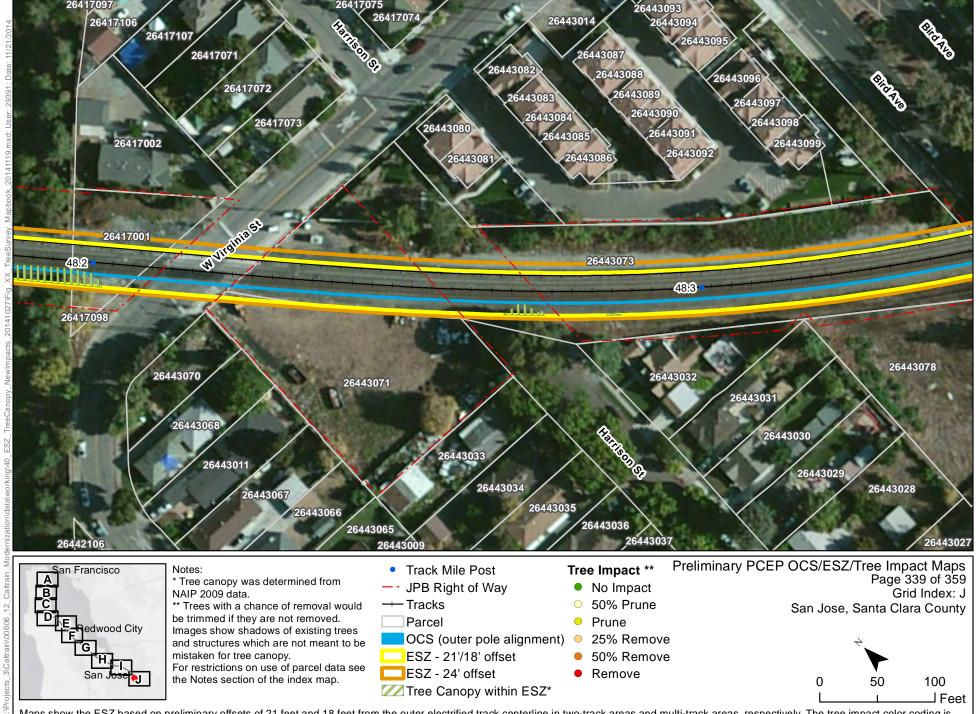
ESZ - 21'/18' offset

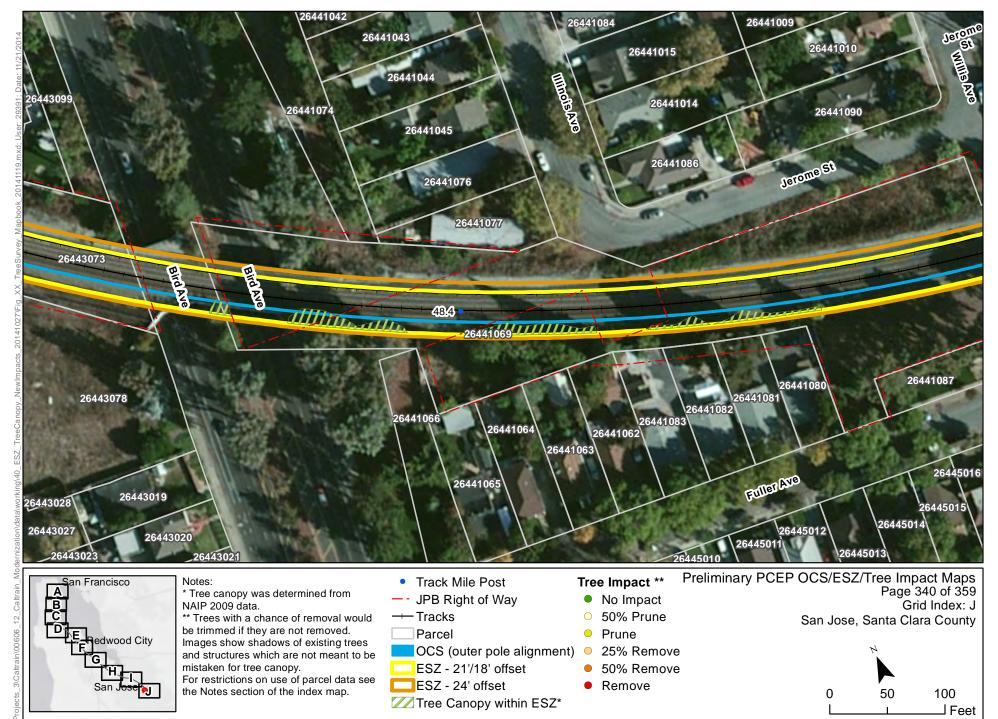
ESZ - 24' offset Tree Canopy within ESZ\* Prune

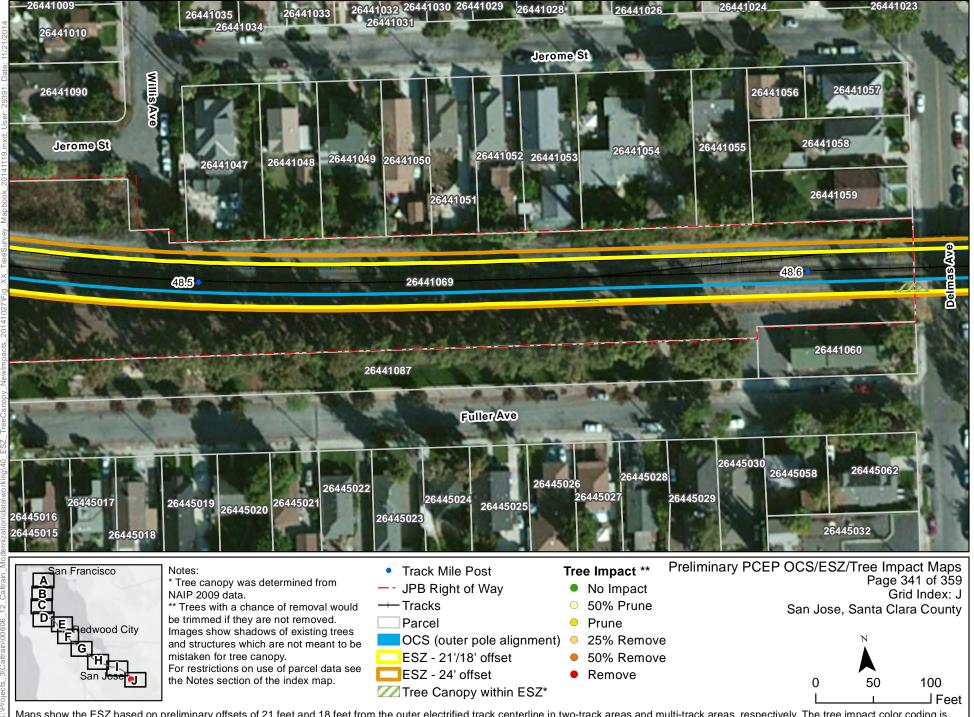
25% Remove

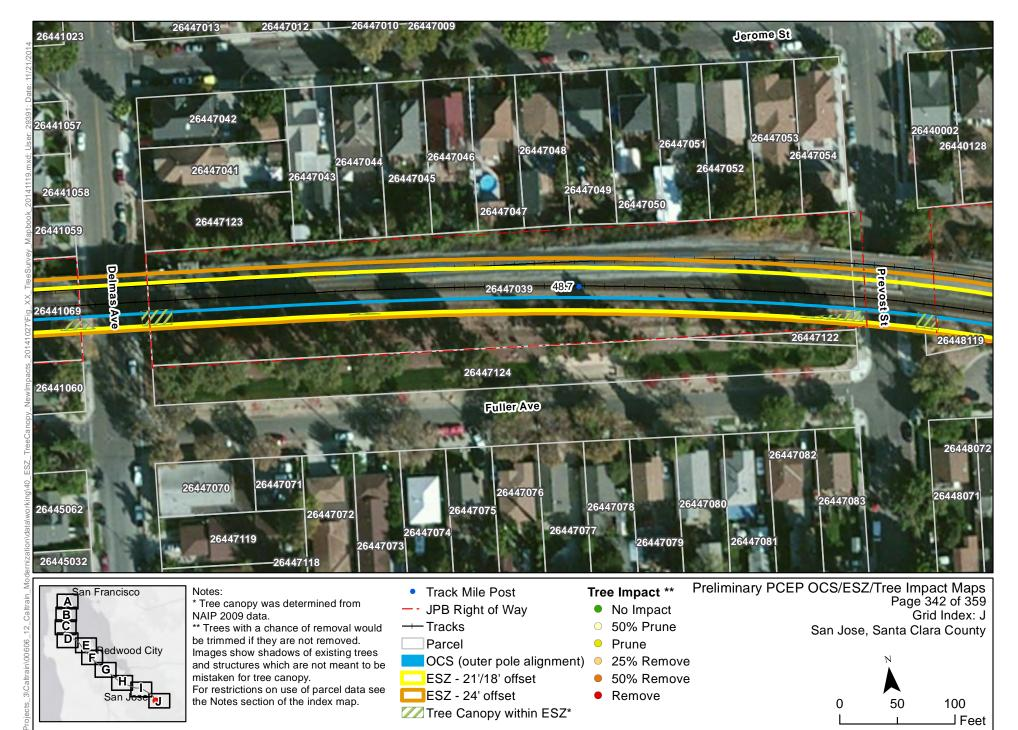
50% Remove Remove

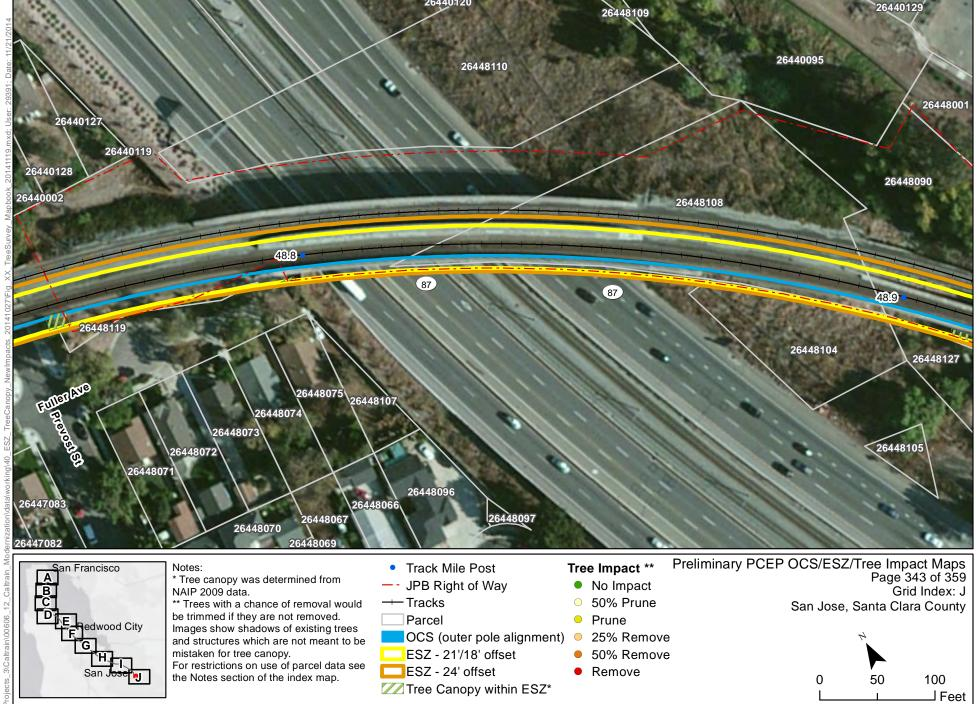


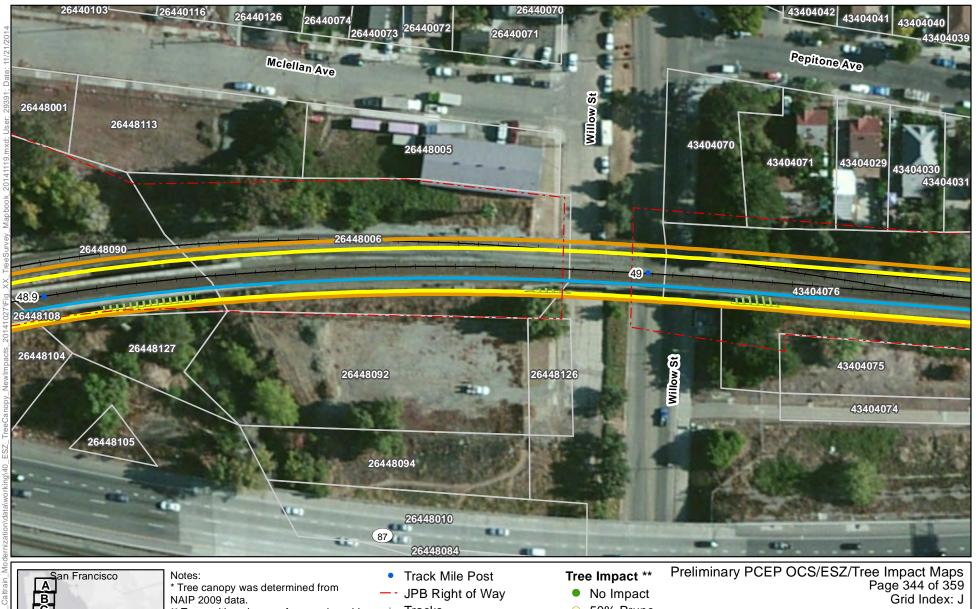














\*\* Trees with a chance of removal would be trimmed if they are not removed. Images show shadows of existing trees and structures which are not meant to be mistaken for tree canopy.

For restrictions on use of parcel data see the Notes section of the index map.

— Tracks

Parcel

OCS (outer pole alignment)

ESZ - 21'/18' offset ESZ - 24' offset

Tree Canopy within ESZ\*

50% Prune

Prune

25% Remove

50% Remove

Remove

San Jose, Santa Clara County

100 J Feet





\* Tree canopy was determined from NAIP 2009 data.

\*\* Trees with a chance of removal would be trimmed if they are not removed. Images show shadows of existing trees and structures which are not meant to be mistaken for tree canopy.

For restrictions on use of parcel data see the Notes section of the index map.

- Track Mile Post
- JPB Right of Way
- Tracks
- Parcel
- OCS (outer pole alignment)
- ESZ 21'/18' offset
- ESZ 24' offset
- Tree Canopy within ESZ\*

#### Tree Impact \*\*


- No Impact
- 50% Prune
- Prune
- 25% Remove
- 50% Remove
- Remove

#### Preliminary PCEP OCS/ESZ/Tree Impact Maps Page 345 of 359

age 345 of 359 Grid Index: J

San Jose, Santa Clara County

0 50 100 I Feet





\* Tree canopy was determined from NAIP 2009 data.

\*\* Trees with a chance of removal would be trimmed if they are not removed. Images show shadows of existing trees and structures which are not meant to be mistaken for tree canopy.

For restrictions on use of parcel data see the Notes section of the index map.

Track Mile Post

-- JPB Right of Way

— Tracks

Parcel

OCS (outer pole alignment)

ESZ - 21'/18' offset

ESZ - 24' offset

Tree Canopy within ESZ\*

Tree Impact \*\*

No Impact

50% Prune

Prune

25% Remove

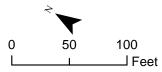
50% RemoveRemove

Remove

Preliminary PCEP OCS/ESZ/Tree Impact Maps Page 346 of 359

age 346 of 359 Grid Index: J

San Jose, Santa Clara County







\* Tree canopy was determined from NAIP 2009 data.

\*\* Trees with a chance of removal would be trimmed if they are not removed. Images show shadows of existing trees and structures which are not meant to be mistaken for tree canopy.

For restrictions on use of parcel data see the Notes section of the index map.

- Track Mile Post
- JPB Right of Way
- Tracks
- Parcel
- OCS (outer pole alignment)
- ESZ 21'/18' offset
- ESZ 24' offset

  Tree Canopy within ESZ\*

### Tree Impact \*\*

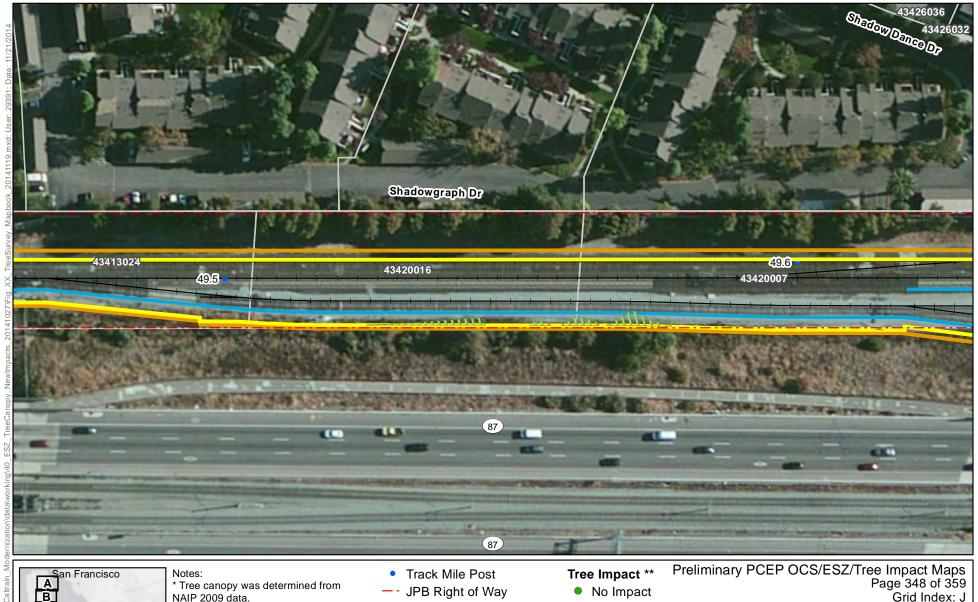
- No Impact
- 50% Prune
- Prune
- 25% Remove
- 50% Remove
- Remove

#### Preliminary PCEP OCS/ESZ/Tree Impact Maps Page 347 of 359

ige 347 of 359 Grid Index: J

San Jose, Santa Clara County

0 50 100 L Feet





NAIP 2009 data.

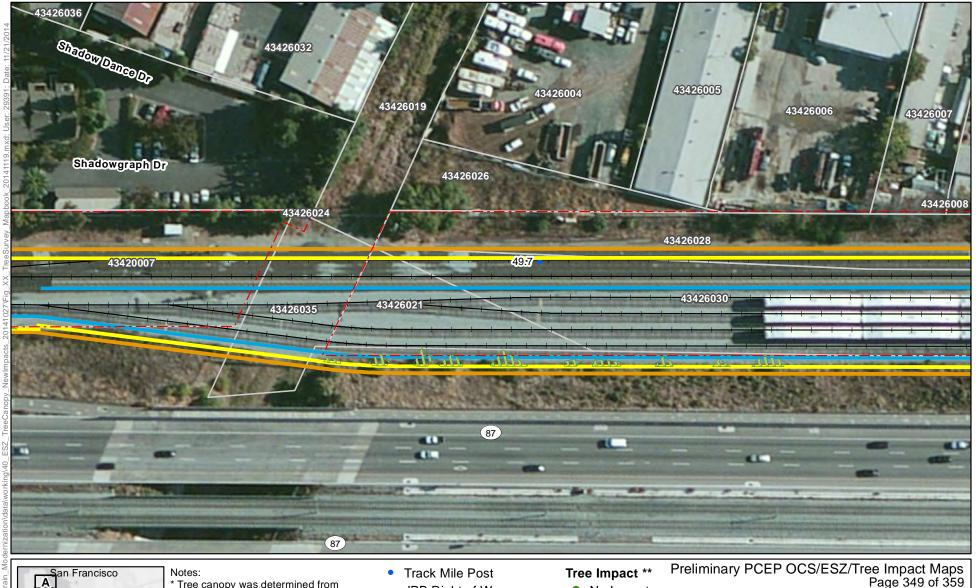
\*\* Trees with a chance of removal would be trimmed if they are not removed. Images show shadows of existing trees and structures which are not meant to be mistaken for tree canopy.

For restrictions on use of parcel data see the Notes section of the index map.

- JPB Right of Way
- Tracks
- Parcel
- OCS (outer pole alignment)
- ESZ 21'/18' offset
- ESZ 24' offset
- Tree Canopy within ESZ\*
- No Impact
- 50% Prune
- Prune
- 25% Remove 50% Remove
- Remove

San Jose, Santa Clara County

100 J Feet

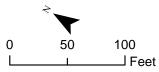




- \* Tree canopy was determined from NAIP 2009 data.
- \*\* Trees with a chance of removal would be trimmed if they are not removed. Images show shadows of existing trees and structures which are not meant to be mistaken for tree canopy.
- For restrictions on use of parcel data see the Notes section of the index map.
- - JPB Right of Way
- Tracks
- Parcel
- OCS (outer pole alignment)
- ESZ 21'/18' offset
- ESZ 24' offset
- Tree Canopy within ESZ\*

- No Impact
- 50% Prune
- Prune
- 25% Remove
- 50% Remove
- Remove

### Page 349 of 359 Grid Index: J San Jose, Santa Clara County







- \* Tree canopy was determined from NAIP 2009 data.
- \*\* Trees with a chance of removal would be trimmed if they are not removed. Images show shadows of existing trees and structures which are not meant to be mistaken for tree canopy.
- For restrictions on use of parcel data see the Notes section of the index map.

- Track Mile Post
- JPB Right of Way
- Tracks
- Parcel
- OCS (outer pole alignment)
- ESZ 21'/18' offset
- ESZ 24' offset
- Tree Canopy within ESZ\*

#### Tree Impact \*\*

- No Impact
- 50% Prune
- Prune
- 25% Remove 50% Remove
- Remove

J Feet

San Jose, Santa Clara County

Grid Index: J

100





\* Tree canopy was determined from NAIP 2009 data.

\*\* Trees with a chance of removal would be trimmed if they are not removed. Images show shadows of existing trees and structures which are not meant to be mistaken for tree canopy.

For restrictions on use of parcel data see the Notes section of the index map.

- Track Mile Post
- - JPB Right of Way
- Tracks
- Parcel
- OCS (outer pole alignment)
- ESZ 21'/18' offset
- ESZ 24' offset
- Tree Canopy within ESZ\*

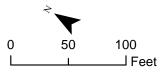
#### Tree Impact \*\*


- No Impact
- 50% Prune
- Prune
- 25% Remove
- 50% Remove
- Remove

#### Preliminary PCEP OCS/ESZ/Tree Impact Maps Page 351 of 359

Grid Index: J

San Jose, Santa Clara County







\* Tree canopy was determined from NAIP 2009 data.

\*\* Trees with a chance of removal would be trimmed if they are not removed. Images show shadows of existing trees and structures which are not meant to be mistaken for tree canopy.

For restrictions on use of parcel data see the Notes section of the index map.

- Track Mile Post
- JPB Right of Way
- Tracks
- Parcel
- OCS (outer pole alignment)
- ESZ 21'/18' offset
- ESZ 24' offset
- Tree Canopy within ESZ\*

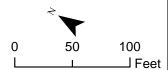
#### Tree Impact \*\*

- No Impact
- 50% Prune
- Prune
- 25% Remove 50% Remove
- Remove

# Preliminary PCEP OCS/ESZ/Tree Impact Maps Page 352 of 359

Grid Index: J

San Jose, Santa Clara County







- \* Tree canopy was determined from NAIP 2009 data.
- \*\* Trees with a chance of removal would be trimmed if they are not removed. Images show shadows of existing trees and structures which are not meant to be mistaken for tree canopy.
- For restrictions on use of parcel data see the Notes section of the index map.

- Track Mile Post
- JPB Right of Way
- Tracks
- Parcel
- OCS (outer pole alignment)
- ESZ 21'/18' offset
- ESZ 24' offset
- Tree Canopy within ESZ\*

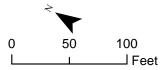
#### Tree Impact \*\*

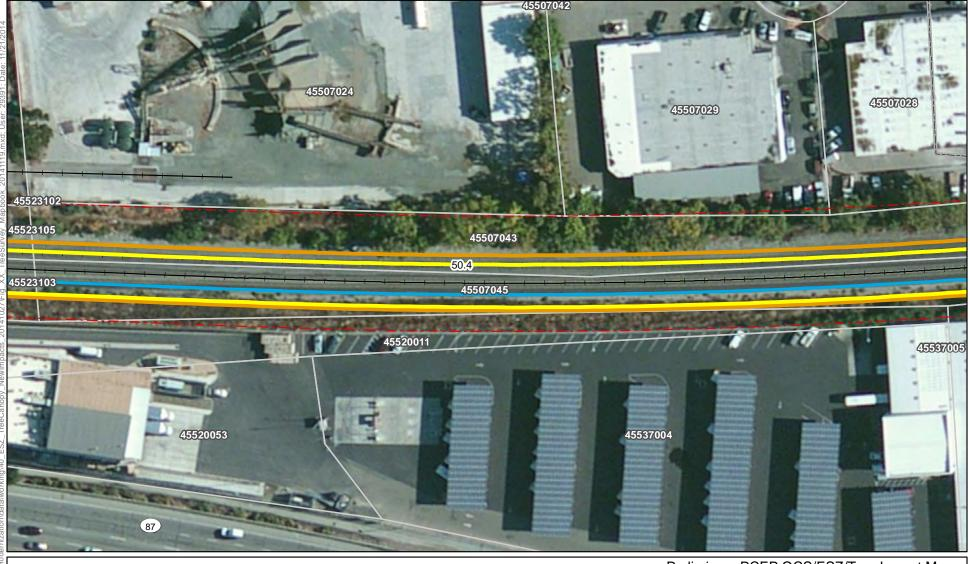
- No Impact
- 50% Prune
- Prune
- 25% Remove 50% Remove
- Remove

# Preliminary PCEP OCS/ESZ/Tree Impact Maps Page 353 of 359

Grid Index: J

San Jose, Santa Clara County







- \* Tree canopy was determined from NAIP 2009 data.
- \*\* Trees with a chance of removal would be trimmed if they are not removed. Images show shadows of existing trees and structures which are not meant to be mistaken for tree canopy.
- For restrictions on use of parcel data see the Notes section of the index map.

- Track Mile Post
- JPB Right of Way
- Tracks
- Parcel
- OCS (outer pole alignment)
- ESZ 21'/18' offset
- ESZ 24' offset
- Tree Canopy within ESZ\*

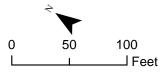
#### Tree Impact \*\*


- No Impact
- 50% Prune
- Prune
- 25% Remove
- 50% Remove
- Remove

Preliminary PCEP OCS/ESZ/Tree Impact Maps Page 354 of 359

Grid Index: J

San Jose, Santa Clara County







\* Tree canopy was determined from NAIP 2009 data.

\*\* Trees with a chance of removal would be trimmed if they are not removed. Images show shadows of existing trees and structures which are not meant to be mistaken for tree canopy.

For restrictions on use of parcel data see the Notes section of the index map.

Track Mile Post

— - JPB Right of Way

— Tracks

Parcel

OCS (outer pole alignment)

ESZ - 21'/18' offset
ESZ - 24' offset

Tree Canopy within ESZ\*

Tree Impact \*\*

No Impact

50% Prune

Prune

25% Remove

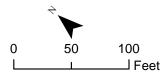
50% Remove

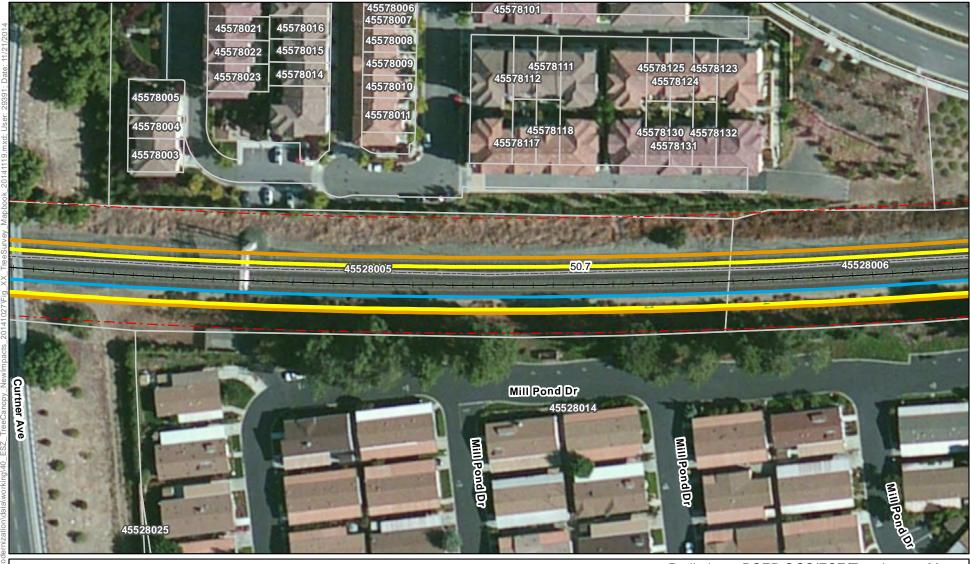
Remove

Preliminary PCEP OCS/ESZ/Tree Impact Maps Page 355 of 359

age 355 of 359 Grid Index: J

San Jose, Santa Clara County







- \* Tree canopy was determined from NAIP 2009 data.
- \*\* Trees with a chance of removal would be trimmed if they are not removed. Images show shadows of existing trees and structures which are not meant to be mistaken for tree canopy.
- For restrictions on use of parcel data see the Notes section of the index map.

- Track Mile Post
- -- JPB Right of Way
- Tracks
- Parcel
- OCS (outer pole alignment)
- ESZ 21'/18' offset
- ESZ 24' offset
- Tree Canopy within ESZ\*

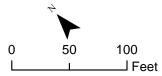
### Tree Impact \*\*

- No Impact
- 50% Prune
- Prune
- 25% Remove
- 50% Remove
- Remove

Preliminary PCEP OCS/ESZ/Tree Impact Maps Page 356 of 359

Grid Index: J

San Jose, Santa Clara County







- \* Tree canopy was determined from NAIP 2009 data.
- \*\* Trees with a chance of removal would be trimmed if they are not removed. Images show shadows of existing trees and structures which are not meant to be mistaken for tree canopy.
- For restrictions on use of parcel data see the Notes section of the index map.

- Track Mile Post
- JPB Right of Way
- Tracks
- Parcel
- OCS (outer pole alignment)
- ESZ 21'/18' offset
- ESZ 24' offset
- Tree Canopy within ESZ\*

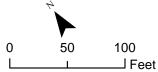
#### Tree Impact \*\*

- No Impact
- 50% Prune
- Prune
- 25% Remove
- 50% Remove
- Remove

Preliminary PCEP OCS/ESZ/Tree Impact Maps Page 357 of 359

Grid Index: J

San Jose, Santa Clara County







- \* Tree canopy was determined from NAIP 2009 data.
- \*\* Trees with a chance of removal would be trimmed if they are not removed. Images show shadows of existing trees and structures which are not meant to be mistaken for tree canopy.
- For restrictions on use of parcel data see the Notes section of the index map.

- Track Mile Post
- JPB Right of Way
- Tracks
- Parcel
- OCS (outer pole alignment)
- ESZ 21'/18' offset
- ESZ 24' offset
- Tree Canopy within ESZ\*

#### Tree Impact \*\*

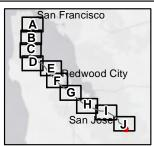
- No Impact
- 50% Prune
- Prune
- 25% Remove
- 50% Remove
- Remove

Preliminary PCEP OCS/ESZ/Tree Impact Maps Page 358 of 359 Grid Index: J

San Jose, Santa Clara County

0 50 100 L J Feet





\* Tree canopy was determined from NAIP 2009 data.

\*\* Trees with a chance of removal would be trimmed if they are not removed. Images show shadows of existing trees and structures which are not meant to be mistaken for tree canopy. For restrictions on use of parcel data see

For restrictions on use of parcel data s the Notes section of the index map.

Track Mile Post

—- JPB Right of Way

— Tracks

Parcel

OCS (outer pole alignment)

ESZ - 21'/18' offset

ESZ - 24' offset

Tree Canopy within ESZ\*

Tree Impact \*\*

No Impact

50% Prune

Prune

25% Remove50% Remove

Remove

Preliminary PCEP OCS/ESZ/Tree Impact Maps Page 359 of 359 Grid Index: J

Grid Index: J Santa Clara County

50 100 L J Feet