Caltrain Transit-Oriented Development

JPB Citizens Advisory Committee
January 17, 2024





Presentation Overview

- Overview of Caltrain TOD Activities
- 2. Caltrain Property Ownership
- 3. Guiding Policies
- Current and Planned TOD Projects



1. Overview of Caltrain TOD Activities





Collaboration with property owners planning for development adjacent to stations





2. Caltrain Property Ownership

Right of Way (ROW):

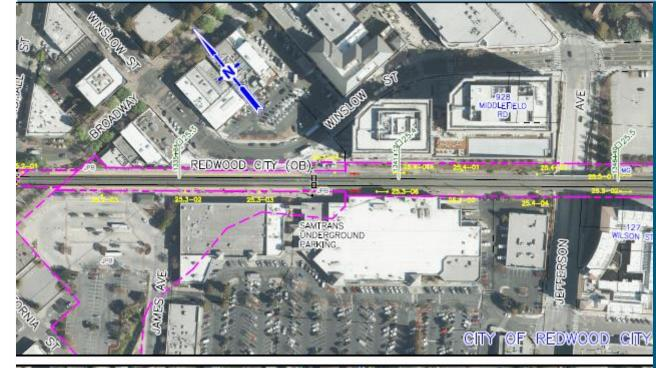
- Purchased from Southern Pacific in 1991
- Southern Pacific retained ownership of development parcels

Stations:

 27 stations from San Francisco to Tamien; stations past Tamien owned by VTA

Other Acquisitions:

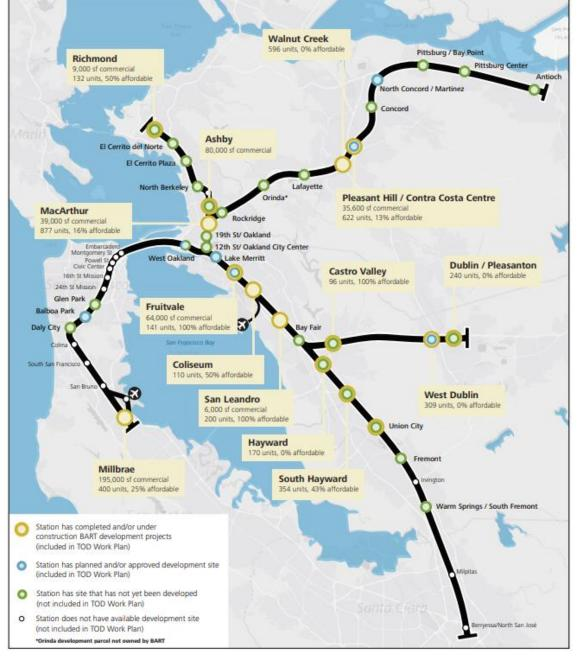
- Central Equipment and Maintenance Facility (CEMOF):
 site purchased from Union Pacific in 2000
- Grade separation projects: minor additions to ROW
- Electrification project: approximately 70 parcels, most between 1.5 and 7 feet wide





Limited Property in Comparison to Peer Agencies

- Compared to many other transit agencies, the JPB's property holdings are limited
- BART system was built beginning in the 1970s, VTA in the 1980's
- Both VTA and BART were planned to include extensive parking lots, leading to significant property ownership



BART TOD PROJECTS AND DEVELOPMENT OPPORTUNITIES

3. Guiding Policies

- Rail Corridor Use Policy
- Caltrain TOD Policy



Rail Corridor Use Policy (RCUP)

- Adopted in 2020
- Guides how JPB-owned property is used in support of the Long-Term Service Vision
- Sets out a process for decisions about "non-railroad uses" on JPB property, such as private development, utilities, community facilities
- Ensures that property needed for future operations and capital projects is preserved
- Determines what properties are available for development



TOD Opportunities Identified by RCUP

- Diridon Station properties, San Francisco Railyard were designated "Special Study Areas" where potential for TOD will be determined via local planning efforts
- Properties identified as having high TOD potential:
 - Redwood City Station: 1.7-acre site, occupied by SamTrans bus facility and used for parking
 - Mountain View Station: 3.1-acre site, includes existing transit center and subject to a VTA easement
- Note: Hayward Park TOD was already underway



Other Opportunity Sites Identified by RCUP as Having "Medium" Potential

Location	Acreage Remaining After Capital Project Overlay	Notes
Williams Ave. & Diana St., San Francisco	1.4 acres	Site occupied with community garden and over tunnel
South San Francisco Station	1.3 acres	Mostly under Hwy 101 and not independently developable
San Mateo Station	1.1 acres	Subject to long term lease with City of San Mateo
2 nd Avenue, San Mateo	0.3 acres	Great location, very small site
Former Hillsdale Station	0.6 acres	Not independently developable
Menlo Park Station	1.2 acres	Very narrow, includes parking and historic station
Sunnyvale Station	0.9 acres	Used as the station's primary access point, shuttle and parking

Caltrain TOD Policy

- Adopted 2020
- Applies to properties that are:
 - Owned by the Agency in fee simple
 - Available for development independent from a capital project (as identified by RCUP)
- 30% affordable housing requirement:
 - 10% of units targeted to households with incomes at or below 50% of Area Median Income (AMI)
 - 10% at or below 80% of AMI
 - o 10% at or below 120% of AMI





TOD Policy Goals

Sustainable Transportation

• Promote Caltrain ridership and sustainable transportation modes

Value Creation

Create value for the Agency consistent with overall agency business strategy

Equity

 Provide appropriate balance of land uses, equity in access, and other benefits in alignment with the priorities of the local community

Complete Communities

Establish station areas as complete communities in partnership with other stakeholders



4. Current and Planned TOD Projects



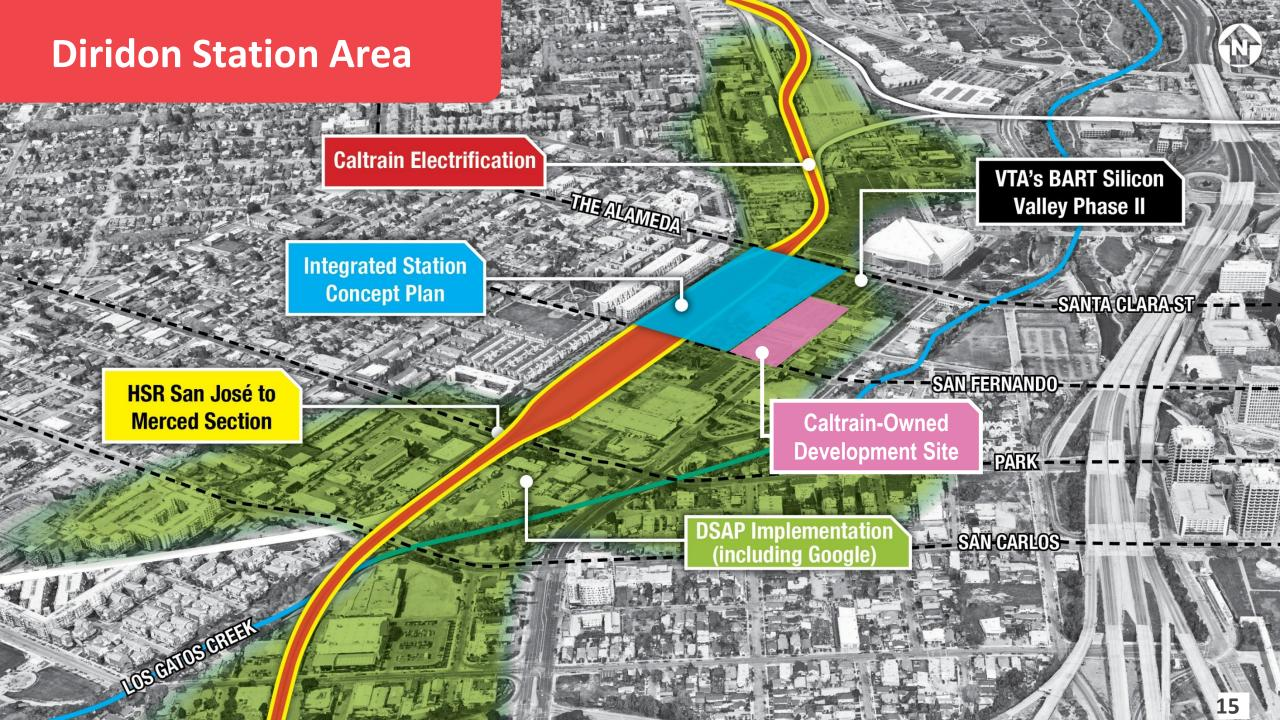
Hayward Park TOD

- The Hayward Park TOD will be Caltrain's first TOD project, including:
 - 191 studio, one- and two-bedroom residential units, including 28 income-restricted units
 - 16 affordable to very low-income households
 - 12 for moderate-income households
 - A publicly accessible bike room
 - An improved bus stop and enhanced bicycle and pedestrian connectivity to the station
- Status:
 - Long-term ground lease executed December 2022
 - Developer is currently working to assemble financing









Key Project Details

- Development Size: 1.1 million square feet of commercial space with ground floor active uses
- Open Space: Approx. 1 acre including plaza + publicly accessible areas
- Height: 16 stories (north building) & 15 stories (south building)
- Parking:
 - 4 levels of underground parking (792 spaces)
 - Part of DSAP Parking Management District
 - 336 indoor bike spaces



Diridon TOD Real Estate Process

City Approval (Expected Q1 2024)

Market
Assessment to
determine
timing

Issue Request for Proposals (RFP) to seek a Developer Partner Selected
Developer
works with the
City to obtain
final approval
for the project

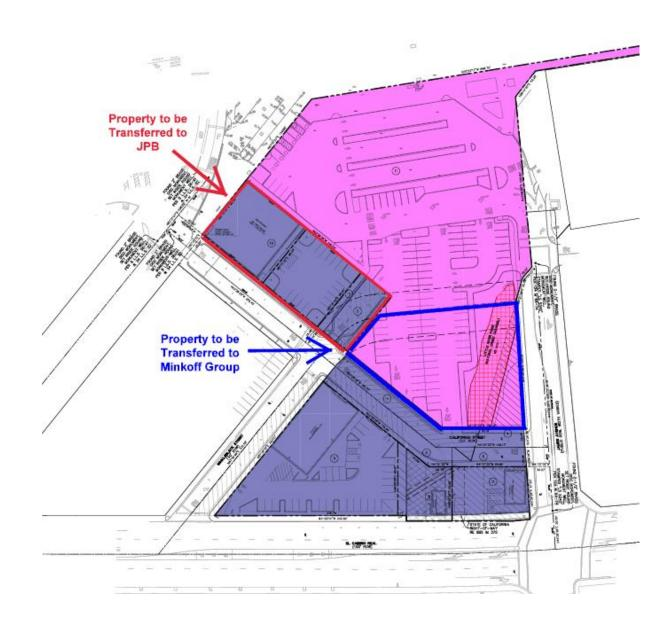
Enter into a long-term ground lease with the developer

Developer delivers project



Redwood City TOD

- Working to "set the table" for future residential development
- Coordinating with the City and the Minkoff Group to plan for a land swap to create a more efficient street grid and enable additional TOD
- Transit District EIR and Plan Amendments enables up to 315 residential units
- Plans to study interim bus transit center needs



San Francisco Railyards


- A 20-acre site that includes 4th & King Station
- Railyard and station do not meet long-term user experience and operation needs
- Property is owned by Prologis and subject to a perpetual operating easement held by the JPB
- Caltrain and Prologis are engaged in a
 Preliminary Business Case (PBC) process to
 identify development concepts that meet
 Caltrain's operational needs and support
 feasible mixed-use development



Railyards TOD Opportunity

Potential for:

- A world-class mixed-use transit-oriented development featuring residential, office, retail and public open space
- New sustainable and resilient station integrating Caltrain with nearby transit
- Improved railyard operations and passenger experience
- New connections between Central SoMa, Showplace Square and Mission Bay neighborhoods





Thank you!

