

# Peninsula Corridor Electrification Update Meeting

South Beach | Rincon | Mission Bay Neighborhood Assoc. September 10, 2018





## Agenda

- Caltrain System Overview
- Project Overview
- Electric Multiple Unit (EMU) Design
- San Francisco Construction Activities
- Questions







## Caltrain System

JBP owns right-of-way from SF to San Jose



- 32 Stations Gilroy to San Francisco
- 92 Weekday Trains
- At-Grade Crossings, viaducts, and bridges
- Intermodal Connections
- Bike Commuters











## **At Capacity Today**





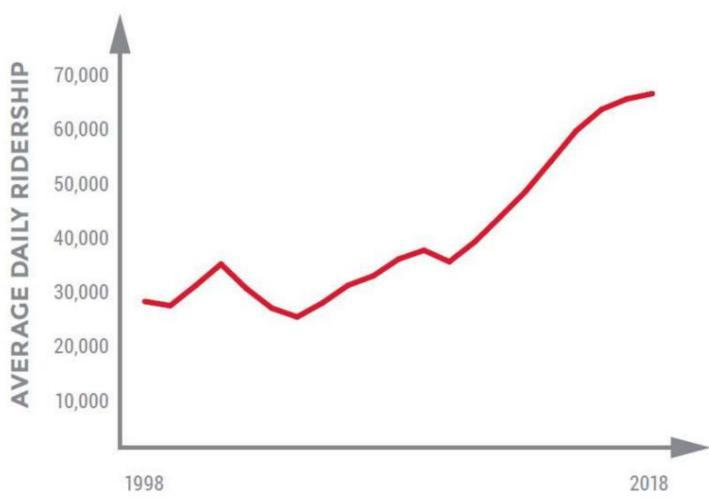


Bi-directional commute with riders standing on trains going southbound and northbound





## Ridership









## Aging Fleet

SERIES	QUANTITY	NUMBER OF SEATS	YEAR OF MANUFACTURE	MAKE	RETIRE DATE
Locamotives					
40 PH-2	5	na	1985	GM - EMD	2015
40PH-2-CAT	15	na	1985-1987	GM - EMD	2015-2017
40 PH-2C	3	na	1998	Boise Locomotiv	e 2028
MP36PH-3C	6	na	2003	Motive Power	2033
Passenger Cars					
allery Trailer	26	142	1985-1987	Nippon Sharyo	2015-2017
allery Trailer	16	148	1985-1987	Nippon Sharyo	2015-2017
allery Trailer	14	120	1999-2000	Nippon Sharyo	2030
allery Cab (Bike)	10	108	1985-1987	Nippon Sharyo	2015-2017
allery Cab (Bike)	6	78	1999-2000	Nippon Sharyo	2030
allery Cab (Bike)	21	97	1985	Nippon Sharyo	2015
i-Level Trailer*	16	149	1997	Bombardier	2027
i-Level Trailer	9	144	2002	Bombardier	2032
i-level Trailer (Bike)	2	114	2002	Bombardier	2032
i-level Trailer (Bike)	5	114	2001-2002	Bombardier	2031-2032
-level Trailer (Bike)	2	114	2008	Bombardier	2038
-level Trailer (Bike)	1	127	2002	Bombardier	2032
i-Level Trailer	6	140	2008	Bombardier	2038

<sup>\*</sup>Trailers recently acquired from Metrolink with refurbishment ongoing.







## Regional Transportation Needs

- US 101 and Interstate 280 Congested
- Corridor supports growing economy
- 75% Caltrain riders commute to work
- 60% are choice riders























## **Project Description**

Area	Project	Service
51 miles	Electrification:	Up to 79 mph
San Francisco to San Jose (Tamien Station)	<ul> <li>Overhead Contact System (OCS)</li> <li>Traction Power Facilities</li> <li>Electric Trains (EMUs)</li> <li>75 percent of fleet</li> </ul>	<ul> <li>Service Increase</li> <li>6 trains / hour / direction</li> <li>More station stops / reduced travel time</li> <li>Restore Atherton &amp; Broadway service</li> <li>Mixed-fleet service (interim period)</li> <li>Continue tenant service</li> <li>ACE, Capital Corridor, Amtrak, Freight</li> </ul>







#### **Service Benefits**

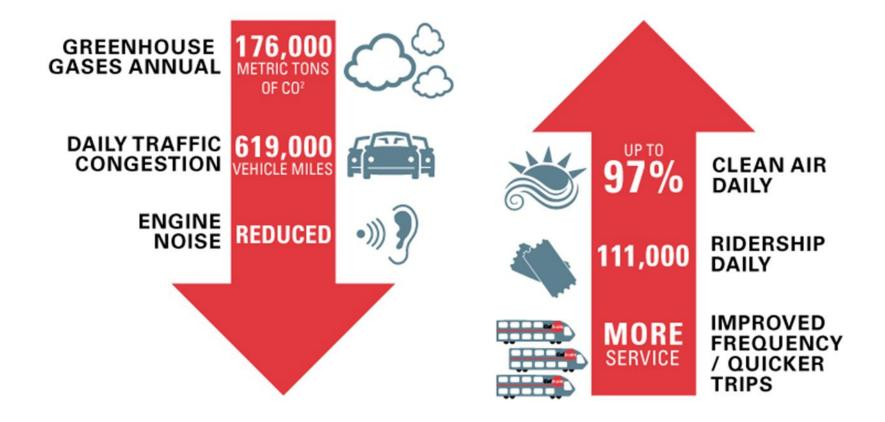
Metric	Today	PCEP		
Example Baby Bullet Train				
Retain 5-6 stops	60 minutes	45 minutes		
Retain SF to SJ 60 minutes	6 stops	13 stops		
Example Redwood City Station				
Train stops / peak hour	3	5		







## Key Regional Benefits (2040)










#### Schedule

#### **MILESTONES**



<sup>\*</sup>Please keep in mind that testing and construction will overlap as each Segment will be tested individually, prior to final system testing.

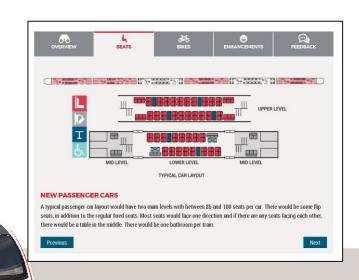






#### **Electric Train**

- 2016 Capacity Board Decision (bike to seat ratio, onboard bathrooms, upper doors 'not precluded')
- 2017 Design Progressed w/ Additional Public Input (exterior design, seat colors, bike storage, ADA restroom)
- 2018 Virtual Reality 360 Tour

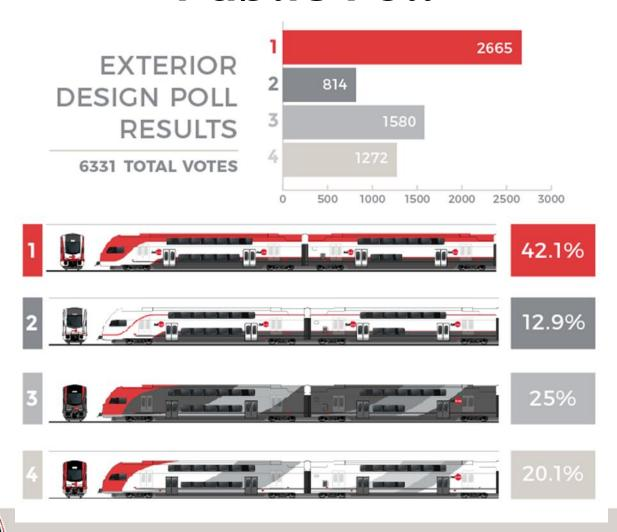








# Electric Train Exterior Design Public Poll








## Electric Train Exterior Design

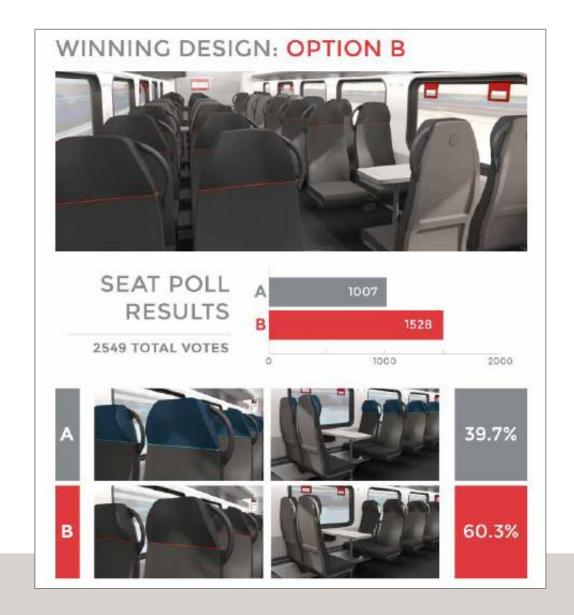
#### WINNING DESIGN: OPTION 1







## Electric Train Seat Design







# Electric Train Onboard Bike Storage Outreach

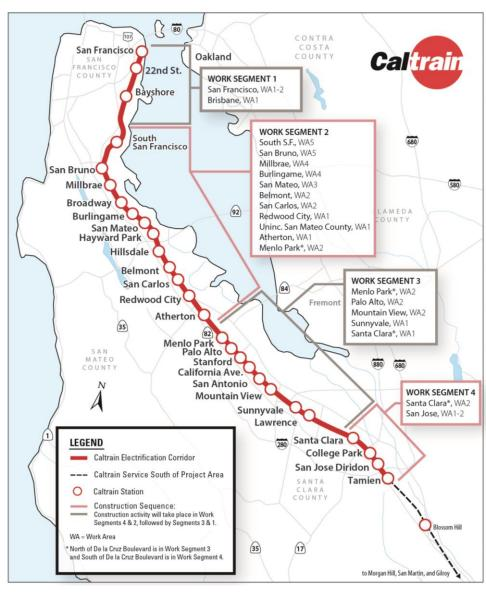






## Cal Mod Construction Phasing

- 51 Miles Corridor
- 4 Work Segments
- 3,000 Poles
- **10 Traction Power Facilities**

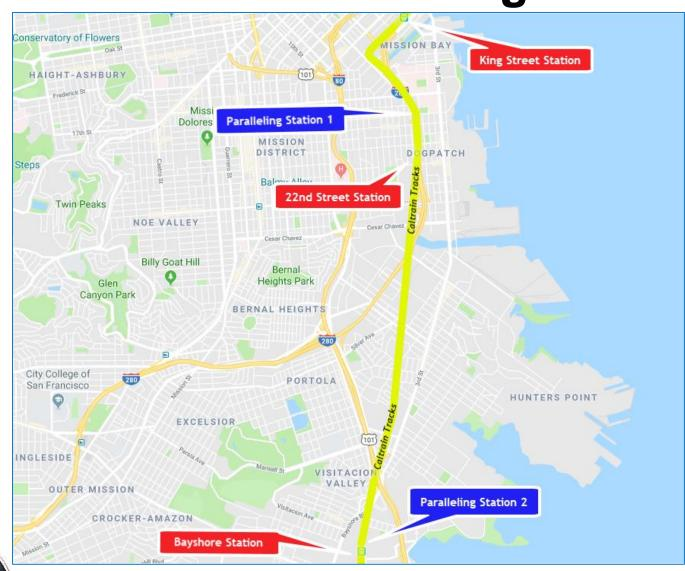








### San Francisco – Work Segment 1









## Field Work Status

Pre-Construction Work Completed	<ul> <li>Utility Survey</li> <li>Geotechnical Investigations</li> <li>Disposal of Soil from Geotechnical Investigations</li> <li>Soil Resistivity Testing</li> <li>Site Surveys</li> <li>Signal Cable Inspections</li> </ul>
Pre-Construction Work In Progress	Foundation Potholing
Future Work	<ul> <li>Tunnel Work</li> <li>Tree Pruning and Removal</li> <li>Foundation Installation</li> <li>Overhead Contact System Pole Installation</li> <li>Overhead Contact System Wire Installation</li> <li>Paralleling Stations</li> </ul>



#### **Future Construction Timeline**

#### San Francisco

Date	Work Activity	Expected Duration*
December 2018	Potholing	3-4 months
Fall 2018	Tunnel Work	7-8 months
Winter 2018	Tree Pruning/Removal	1-2 months
Spring 2019	Foundation Installation	2-3 months
Summer 2019	Pole/Wire Installation	4-5 months
Summer 2019	Paralleling Station Construction	3-5 months



\*Expected duration indicates first and last day of activity. Number of actual work days will be fewer.





# Potholing











#### San Francisco Tunnel Work

- Work on the four San Francisco Tunnels:
  - Overhead Contact System Installation
  - Grouting and Notching
  - Drainage and Track Work
- Pre-construction: September 2018
- 24 hour/day weekend work





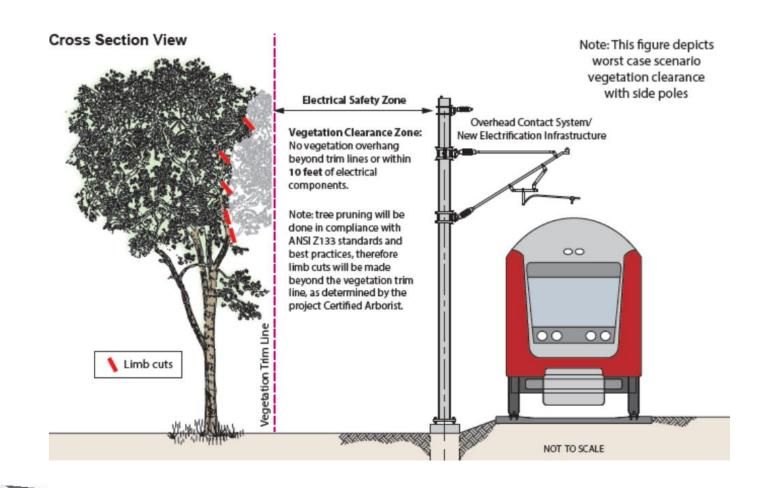
## Caltrain Service During Tunnel Work

- Weekends Oct 6, 2018 to Late March
  - Caltrain service north of the Bayshore Station will be suspended on 24 consecutive weekends
  - Bus service will be provided from Bayshore to 4<sup>th</sup> and King and 22<sup>nd</sup> Street stations
- Caltrain weekday service will remain unchanged
- Caltrain service south of Bayshore will remain unchanged
- Bus schedule will be available in mid-September





## Tree Pruning and Replacement







#### City and County of San Francisco: Tree Pruning and Replacement Plan

City	1 6	C	
City and	i Colinty	v or San	Francisco
City alle		, oi saii	i i di i cisco

	Caltrain Right of Way	Public Property	Private Property	
Trees Removed	8	16	0	
Trees Pruned >25%	6	6	0	
Trees Pruned <25%	10	2	0	

52 Trees will be replaced per the San Francisco Tree Replacement Plan



Note: Information may change as the design progresses





## 4th and King Tree Information

- 16 public street trees along King Street are planned for removal
- Tree replacement locations have been coordinated with the City and County of San Francisco
- Will be planted in areas that are not affected by Electrical Safety Zone








#### Foundation Installation

- Excavation
- Rebar and Anchor Installation
- Electrical Grounding
- Concrete Fill






## Foundation Installation











#### Pole Installation


- 3,000 Installed throughout Corridor
  - Approx. 250 poles in San Francisco
- Pole Height: 30-45.5'
- Pole Spacing: ~180' apart





### Pole Installation











# **Stringing Wire**











#### **Traction Power Facitilies**

- 10 Traction Power Facilities Installed throughout Corridor
  - 2 Paralleling Stations installed in San Francisco
  - Gantry structures up to 50'
- Provides electrical power to trains through the Overhead Contact System (OCS)
- Unmanned station
- Day and weekend construction work
- Limited night work during construction





## **Construction Impacts**

- Daytime work and night work from 8 p.m.- 6 a.m.
- Some 24 hour/day work on weekends
- Crews will utilize acoustical barrier blankets and position lights away from homes
- Dedicated hotline for construction complaints





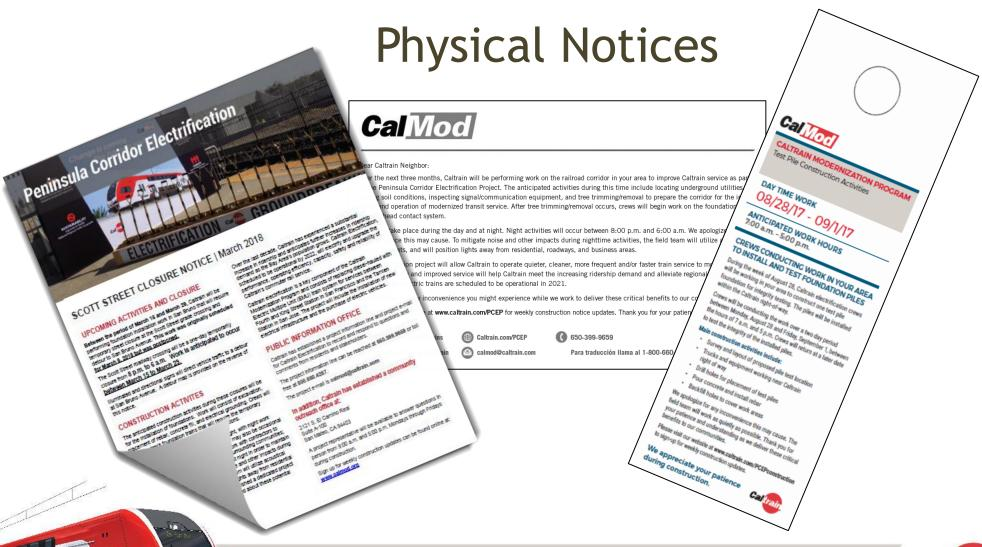
#### **Public Outreach**

- Subscribe to Weekly Updates
  - Visit <u>www.calmod.org/get-involved</u>
- Additional Community Meetings Before:
  - Pole and Wire Installation
  - Paralleling Station Construction
- Social Media
- Construction Outreach Office





#### **Public Outreach**







#### CALMOD CONTACT INFORMATION

**WEBSITE (4)** CalMod.org

EMAIL @ CalMod@caltrain.com

**PHONE (** 650-399-9659 800-660-4287 (Toll Free)

OFFICE ② 2121 S. El Camino, Suite A-100 San Mateo, CA 94403 9 a.m. - 5 p.m. Monday - Friday FACEBOOK (1) www.facebook.com/caltrain

TWITTER (2) @caltrain



